



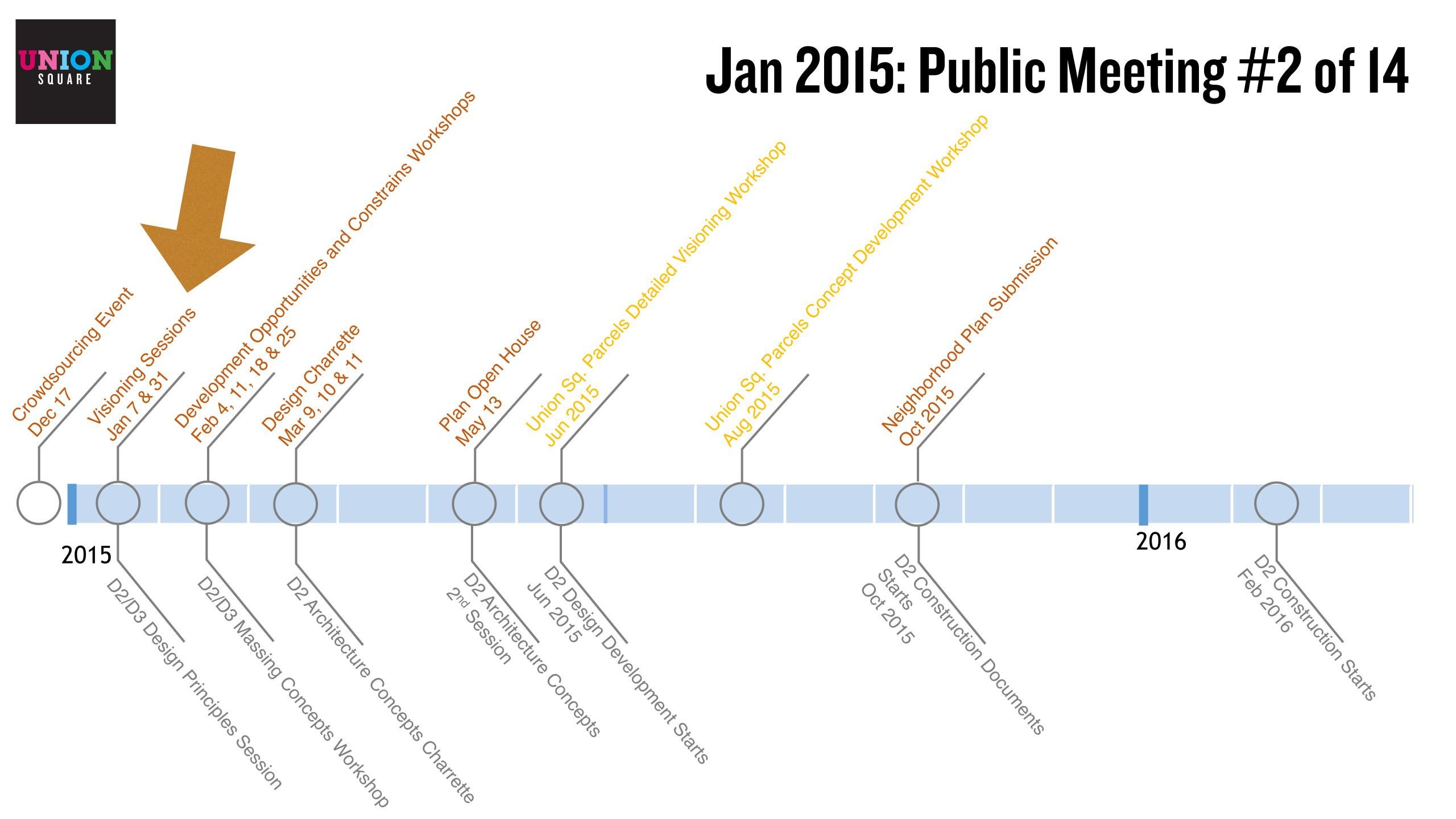


PRINCIPLE +



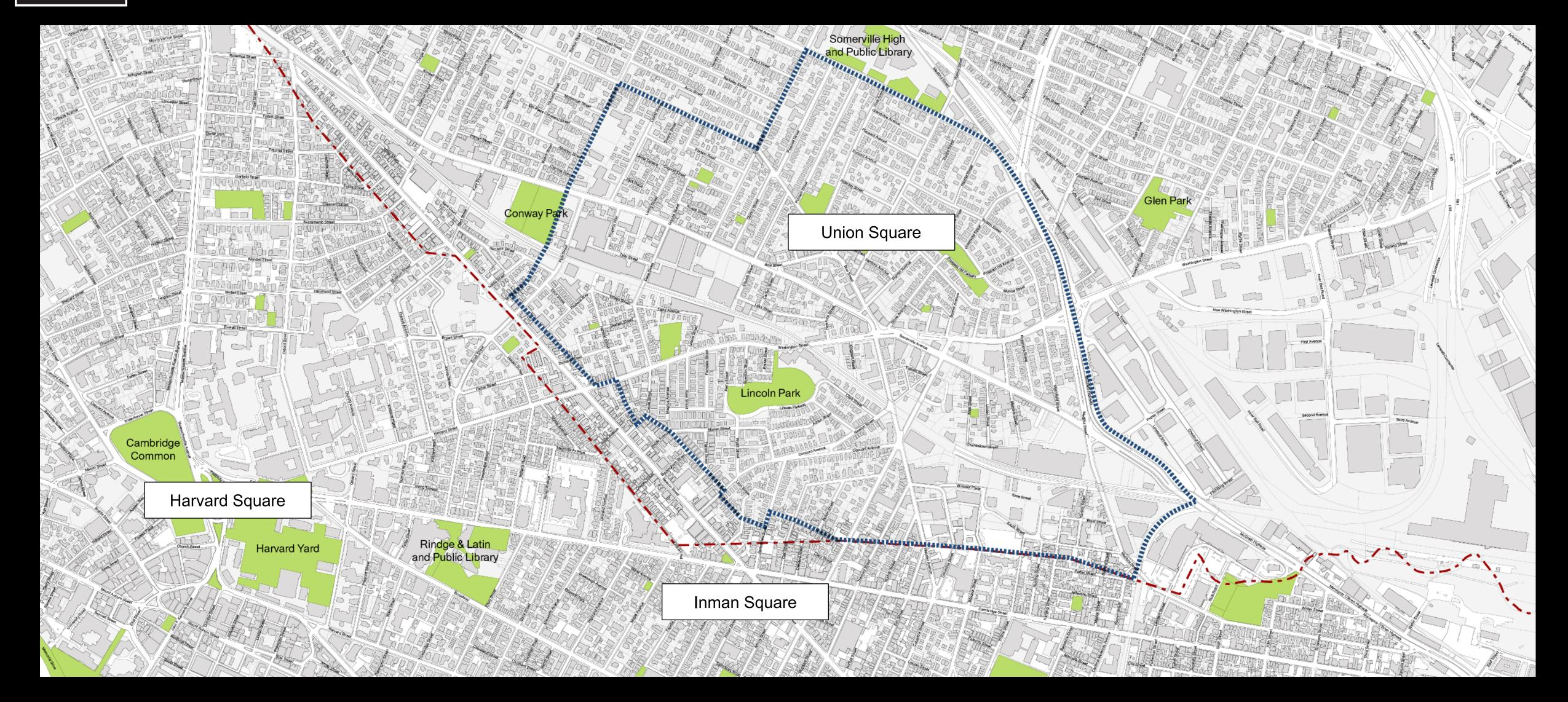
utile







Study Area





UNION SQUARE TONIGHTS AGENDA

- 1. Crowdsourcing Feedback Presentation
- 2. Mapping Activity
- 3. Visual Preference Survey
- 4. US2 Presentation & Activity
- 5. Groups Report Out



WHY CREATE A NEIGHBORHOOD





SomerVision

City of Somerville, Massachusetts Comprehensive Plan | 2010-2030

Endorsed by the Somerville Board of Aldermen April 12th, 2012

Adopted by the Somerville Planning Board April 19th, 2012



Somerville: an Exceptional Place to Live, Work, Play, and Raise a Family

Somerville by DESIGN

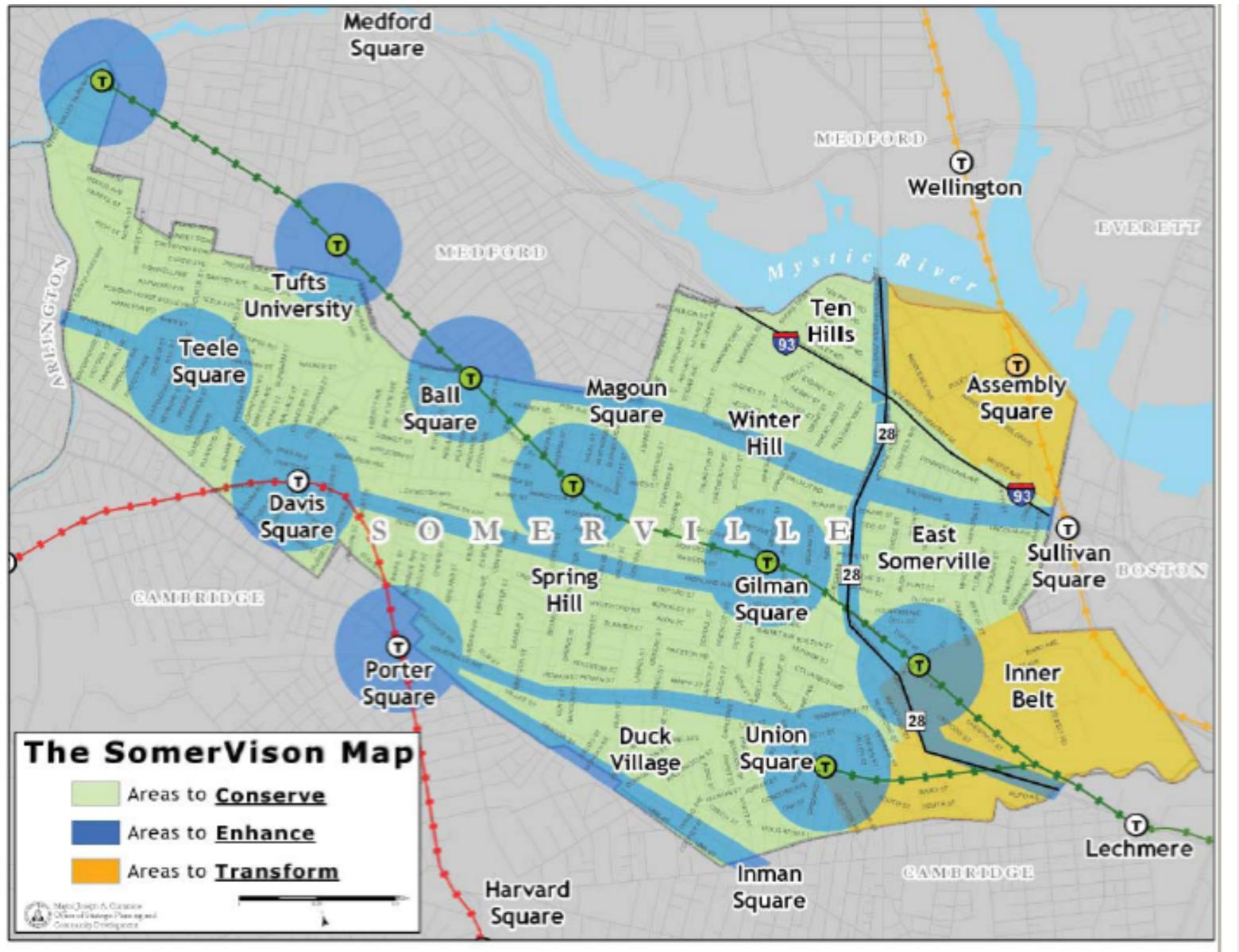




Somerville DESIGN



Somerville by DESIGN



The SomerVision Map illustrates our Vision for the community to:

Conserve

our great residential neighborhoods

Enhance

our funky squares and commercial corridors

Transform

opportunity areas on the eastern and southern edges of Somerville.



Somerville by DESTGN



30,000 New Jobs as part of a responsible plan to create opportunity for all Somerville workers and entrepreneurs



125 New Acres of Publicly-Accessible Open Space as part of our realistic plan to provide high-quality and well-programmed community spaces



6,000 New Housing Units - 1,200 Permanently Affordable as part of a sensitive plan to attract and retain Somerville's best asset: its people.



50% of New Trips via Transit, Bike, or Walking as part of an equitable plan for access and circulation to and through the City.



85% of New Development in Transformative Areas as part of a predictable land use plan that protects neighborhood character



WHAT DID WE LEARN AT THE CROWDSOURGING EVENT?

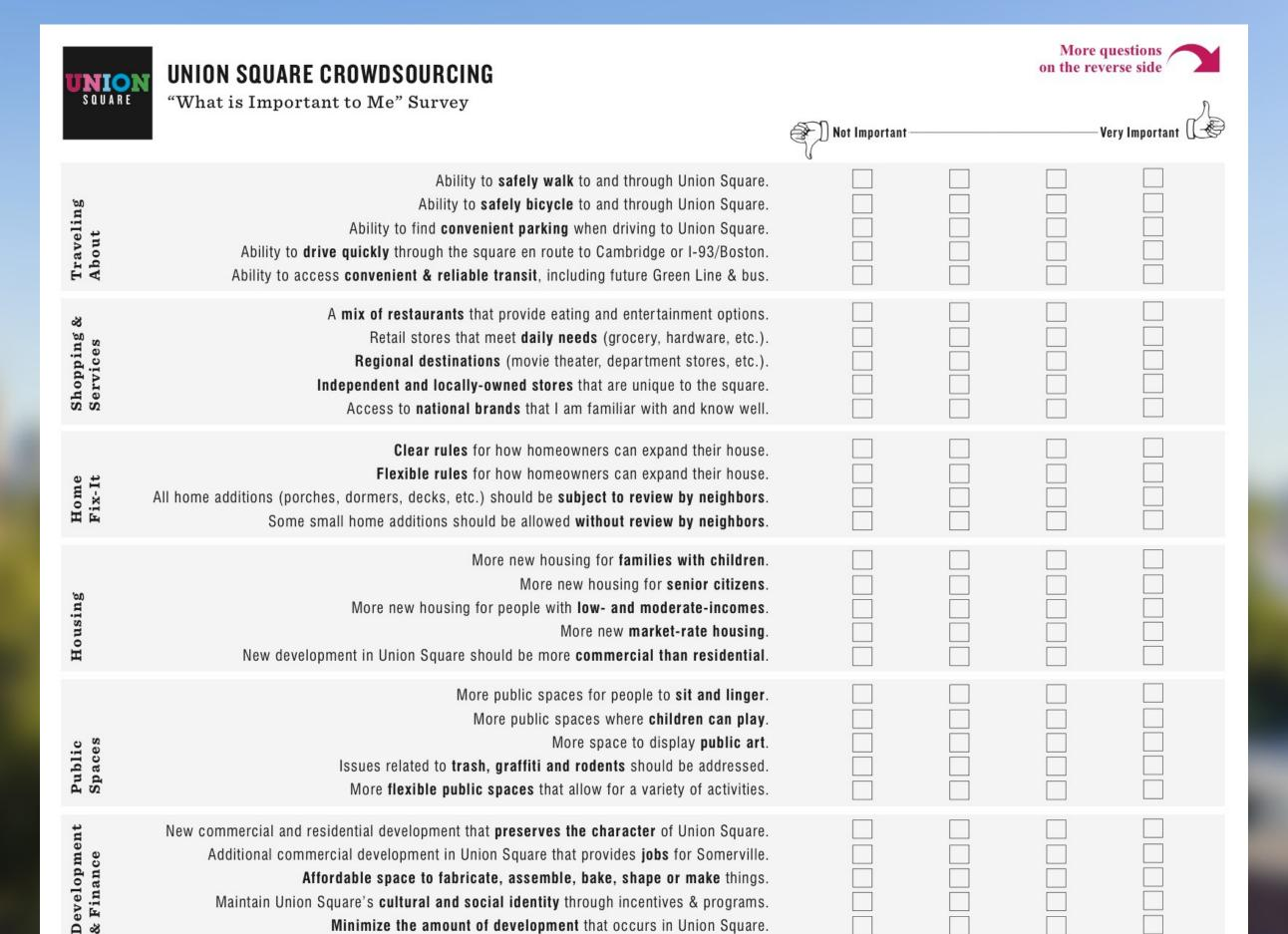




SURVEY RESULTS

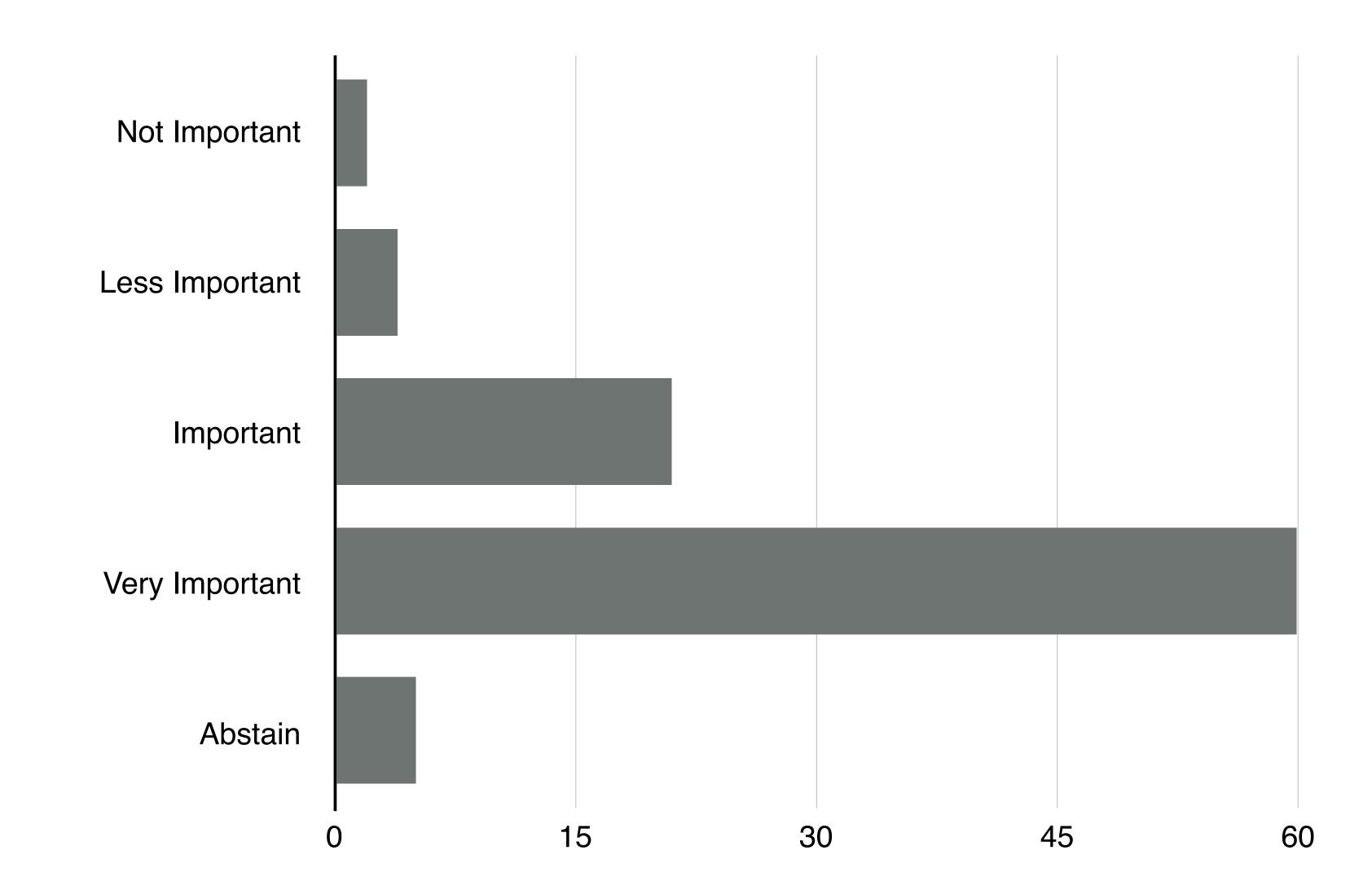
Preliminary

www.somervillebydesign.com



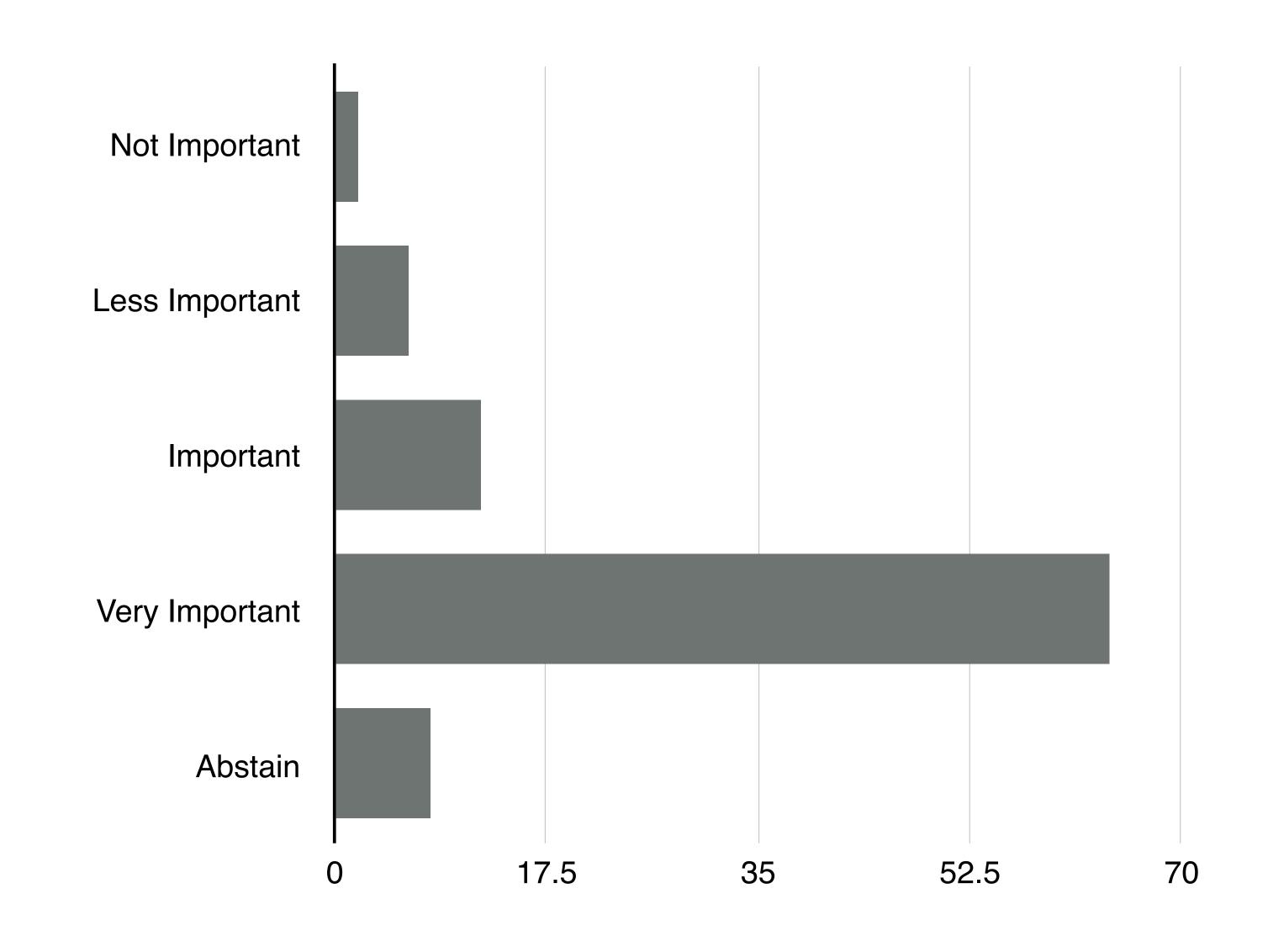


MORE FLEXIBLE PUBLIC SPACES THAT ALLOW FOR A VARIETY OF ACTIVITIES



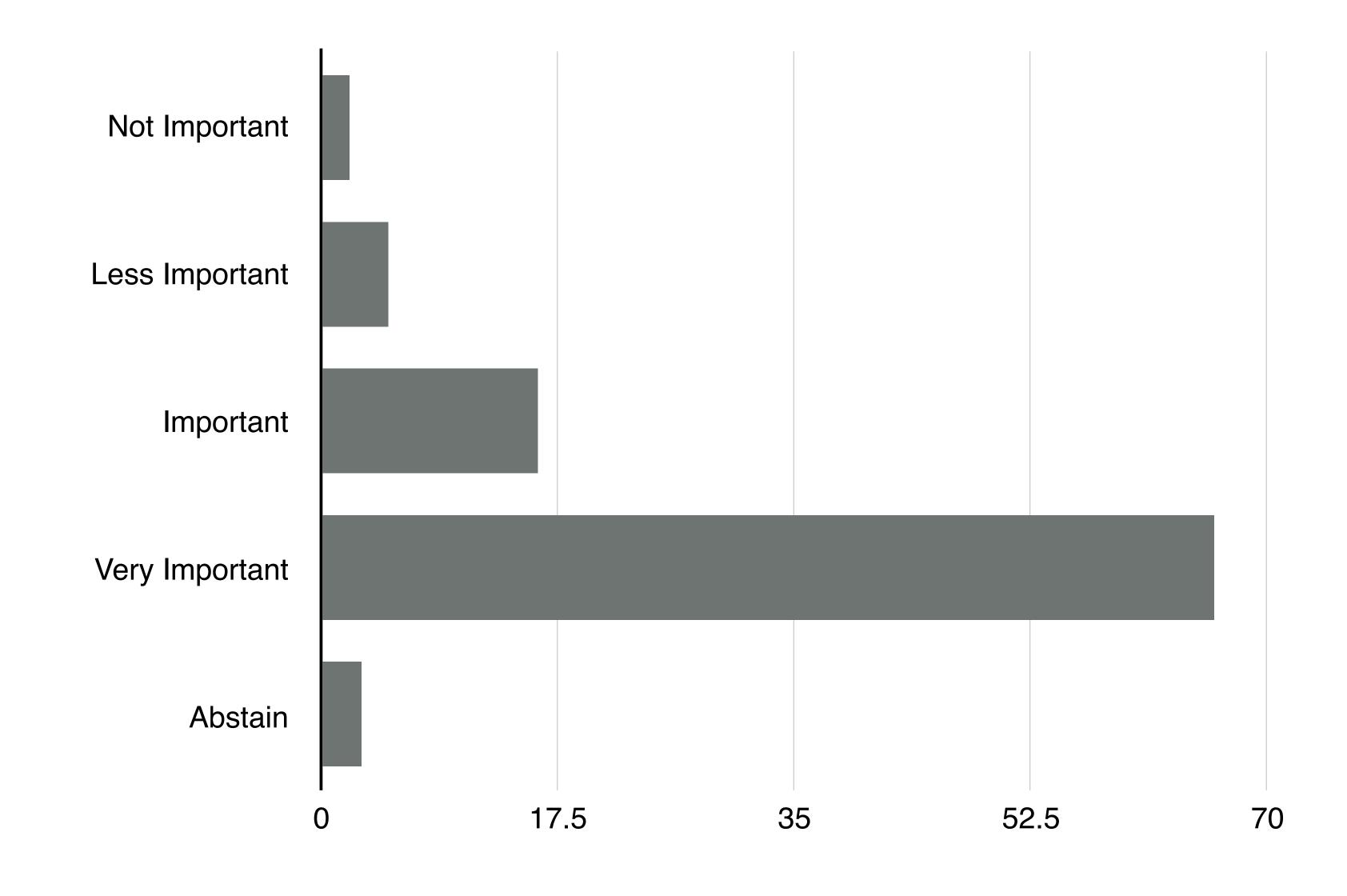


NEW COMMERCIAL & RESIDENTIAL DEVELOPMENT THAT PRESERVES THE CHARACTER OF UNION SQUARE



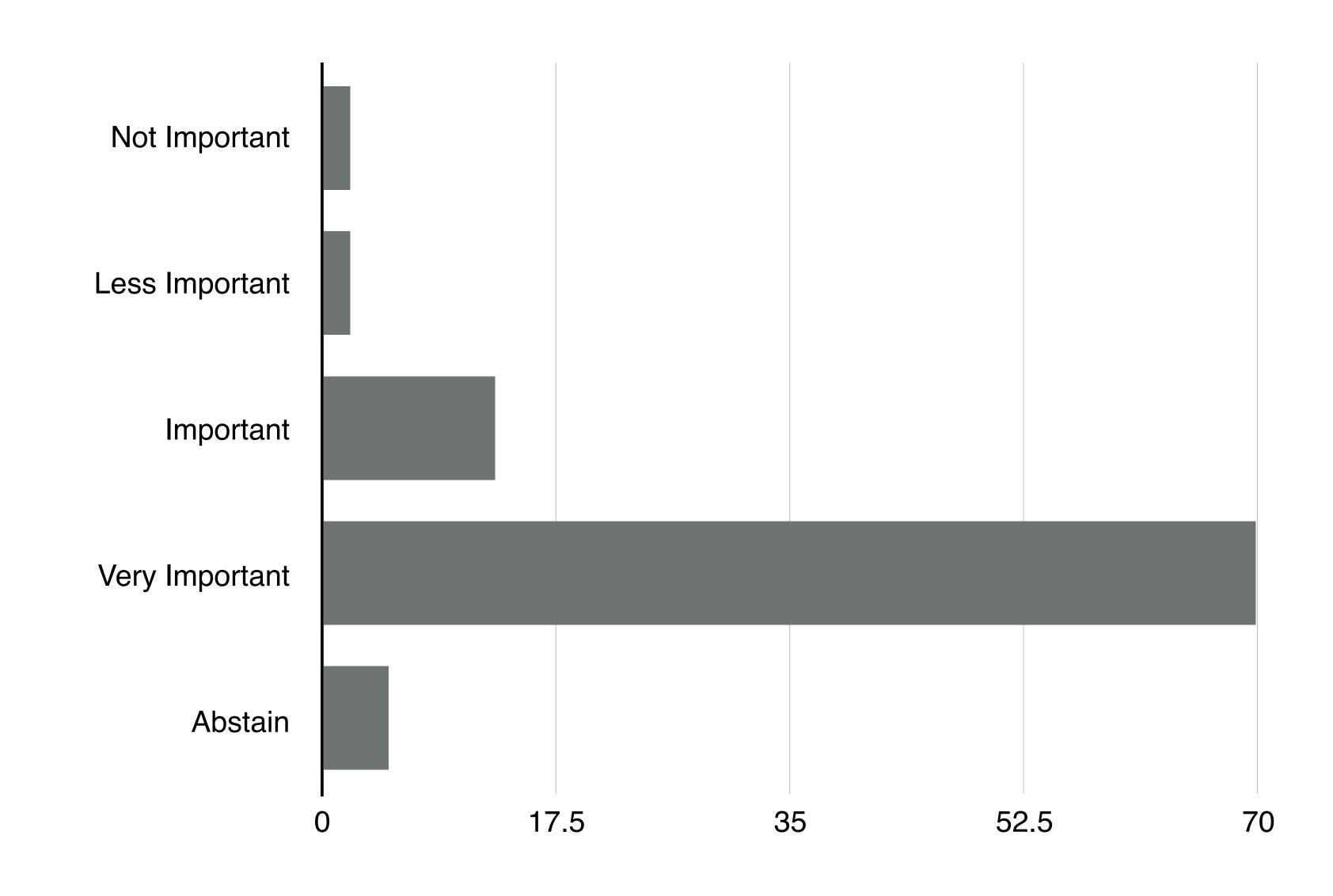


ABILITY TO SAFELY BICYCLE TO AND THROUGH UNION SQUARE



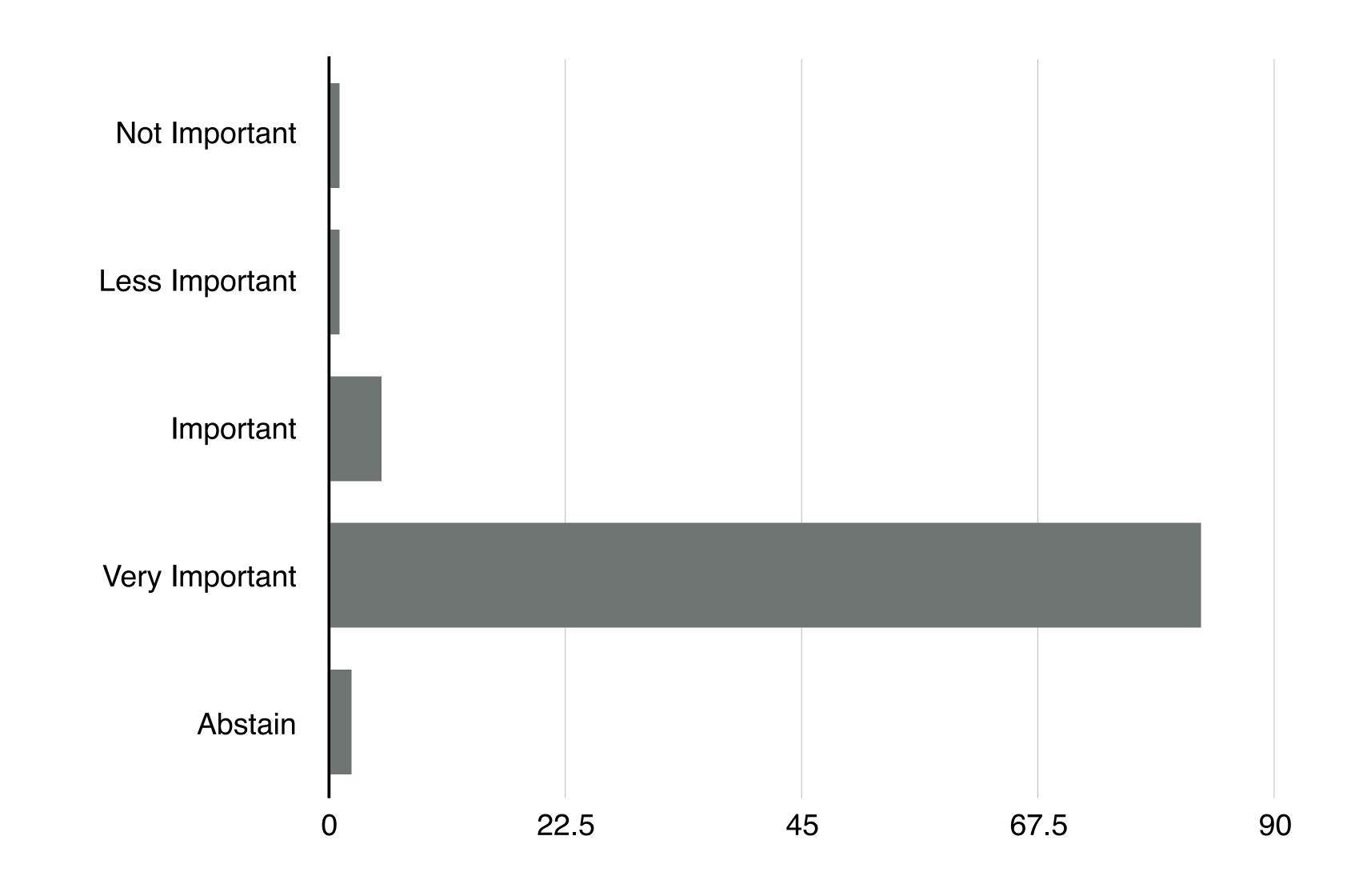


INDEPENDENT & LOCALLY OWNED STORES THAT ARE UNIQUE TO THE SQUARE.





ABILITY TO SAFELY WALK TO AND THROUGH UNION SQUARE





WHATARETHE WORKSHOP TOPICS FOR FEBRUARY?

FEB 4, 11, 18, & 25

Development Opportunities

& Constraints Workshops

6:30 PM



FEB 4th

Development Opportunities

& Constraints Workshops #1

6:30 PM

PLACEMAKING

Keeping Union Square unique using art, retail, public space and more.



FEB 11th

Development Opportunities

& Constraints Workshops #2

6:30 PM

REAL ESTATE MARKETS

Housing and commercial development economics.



FEB 18th

Development Opportunities

& Constraints Workshops #3

6:30 PM

PROJECT REALITIES

Traffic, parking and brownfield redevelopment.



FEB 25th

Development Opportunities

& Constraints Workshops #4

6:30 PM

GIVING SHAPE TO D2 & D3

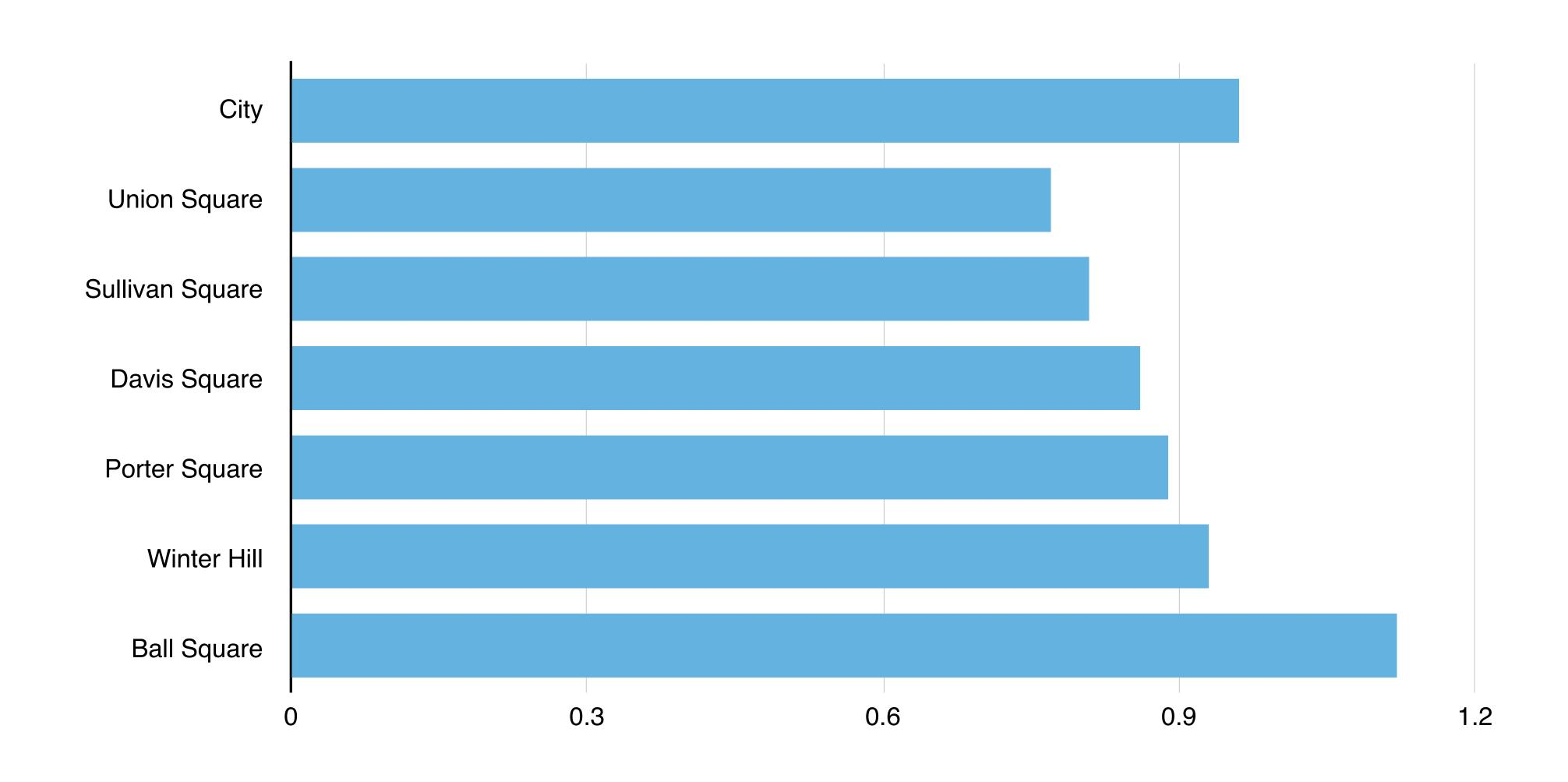
Massing and program workshop.



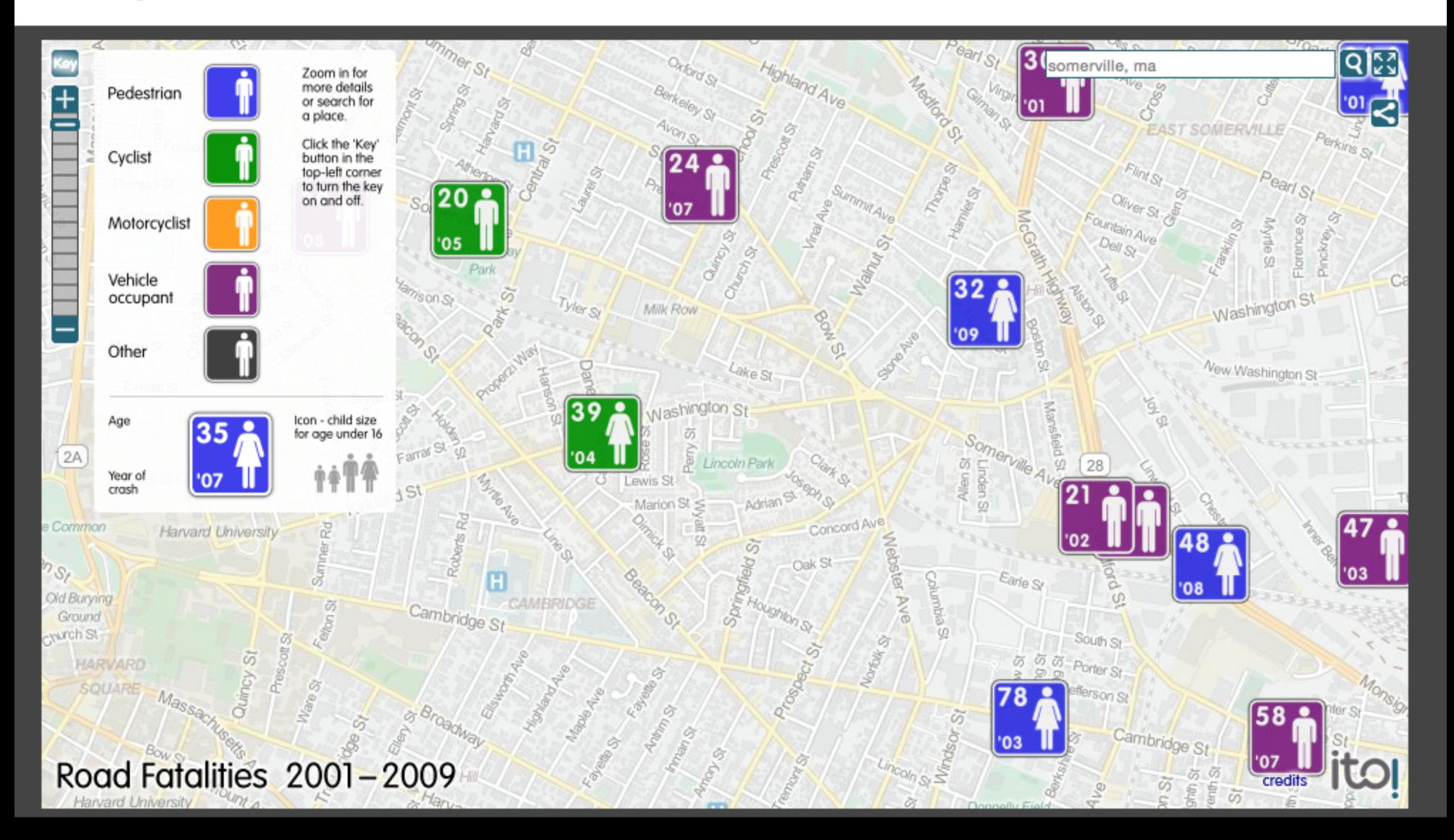




Registered vehicles per household within 1/4 mi. of square



ito! road fatalities usa



PEDESTRIAN SURVIVAL PROBABILITY

IF HIT BY A VEHICLE AT

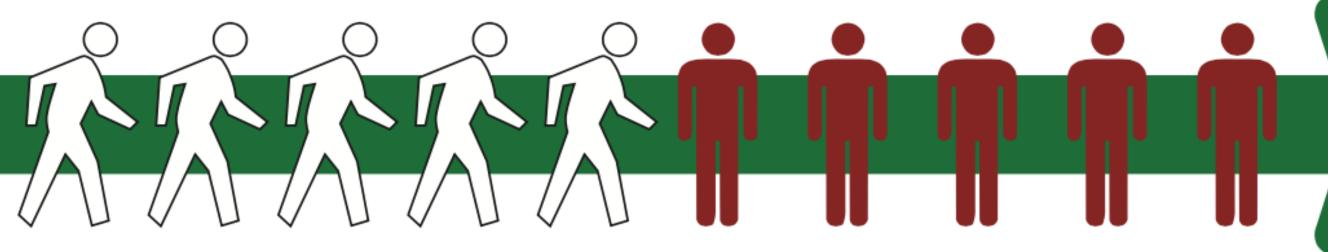




9 out of 10 pedestrians survive.

IF HIT BY A VEHICLE AT


SPEED LIMIT



5 out of 10 pedestrians survive.

IF HIT BY A VEHICLE AT

SPEED LIMIT 40



Only 1 out of 10 pedestrians survive.



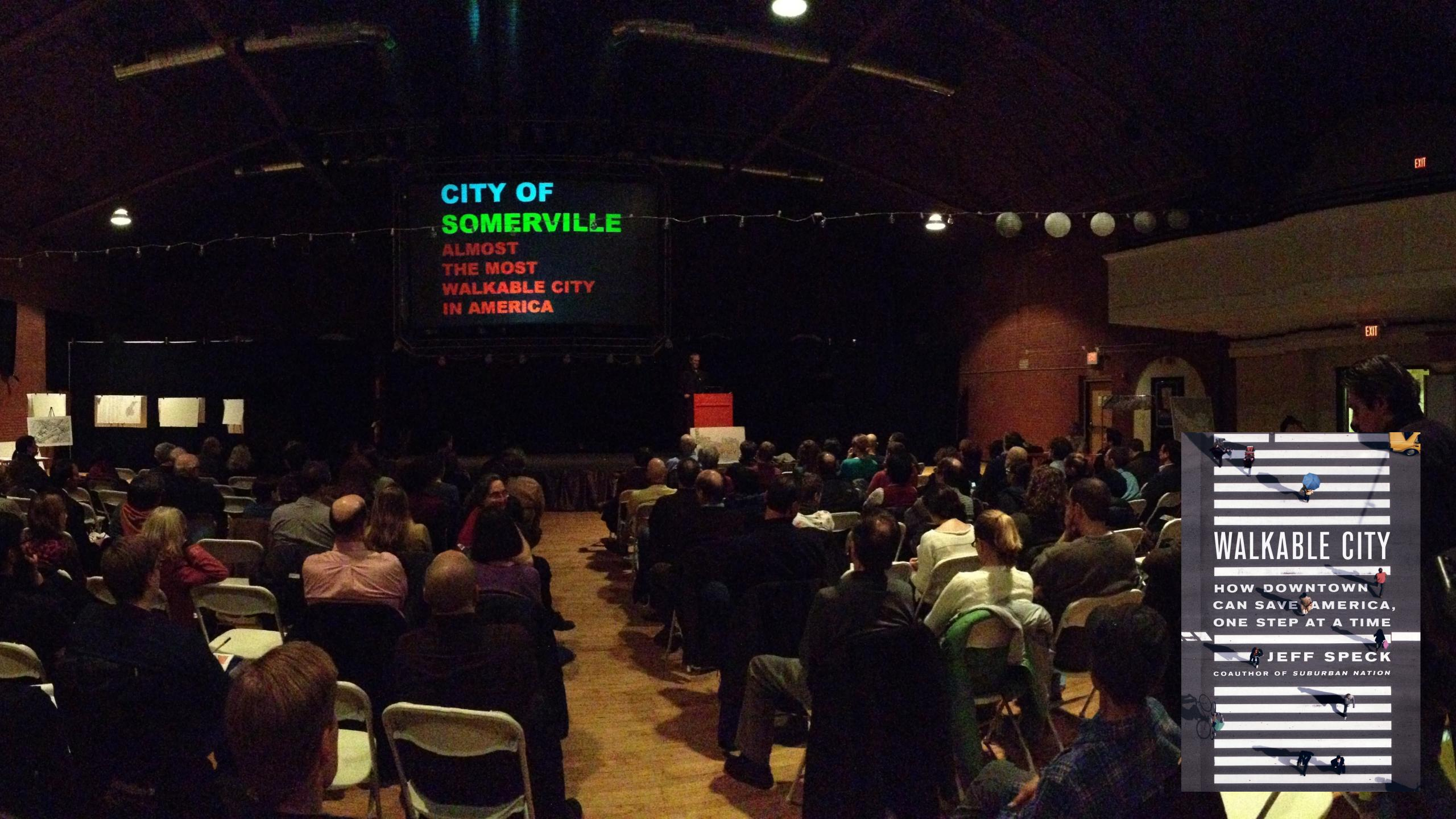
Team Better Block installation in 2014













Can't just be about cafes, what 's missing from the main street?



FOOD

Cafe -

Bar -

American -

Italian

Asian -

Middle Eastern

Pizza

Seafood -

Bakery

Vegetarian

Latin -

Ice Cream

Breakfast

Grocery -

Deli -

Sports Bar -

Irish -

Fine Dining -

Brewery -

RETAIL

Gift -Home Accessory -

Furniture -

Sporting

Liquor -

Apparel-womens -

Apparel-mens-

Apparel-junior-

Apparel -

Shoes

Technology

Toys

Music

Books -

Apothecary

Personal Accessories

Pharmacy -

Hardware

Handmades -

Antiques -

SERVICE

Dry Cleaner -

Laundromat

Bank -

Gym -

Shipping/Copying -

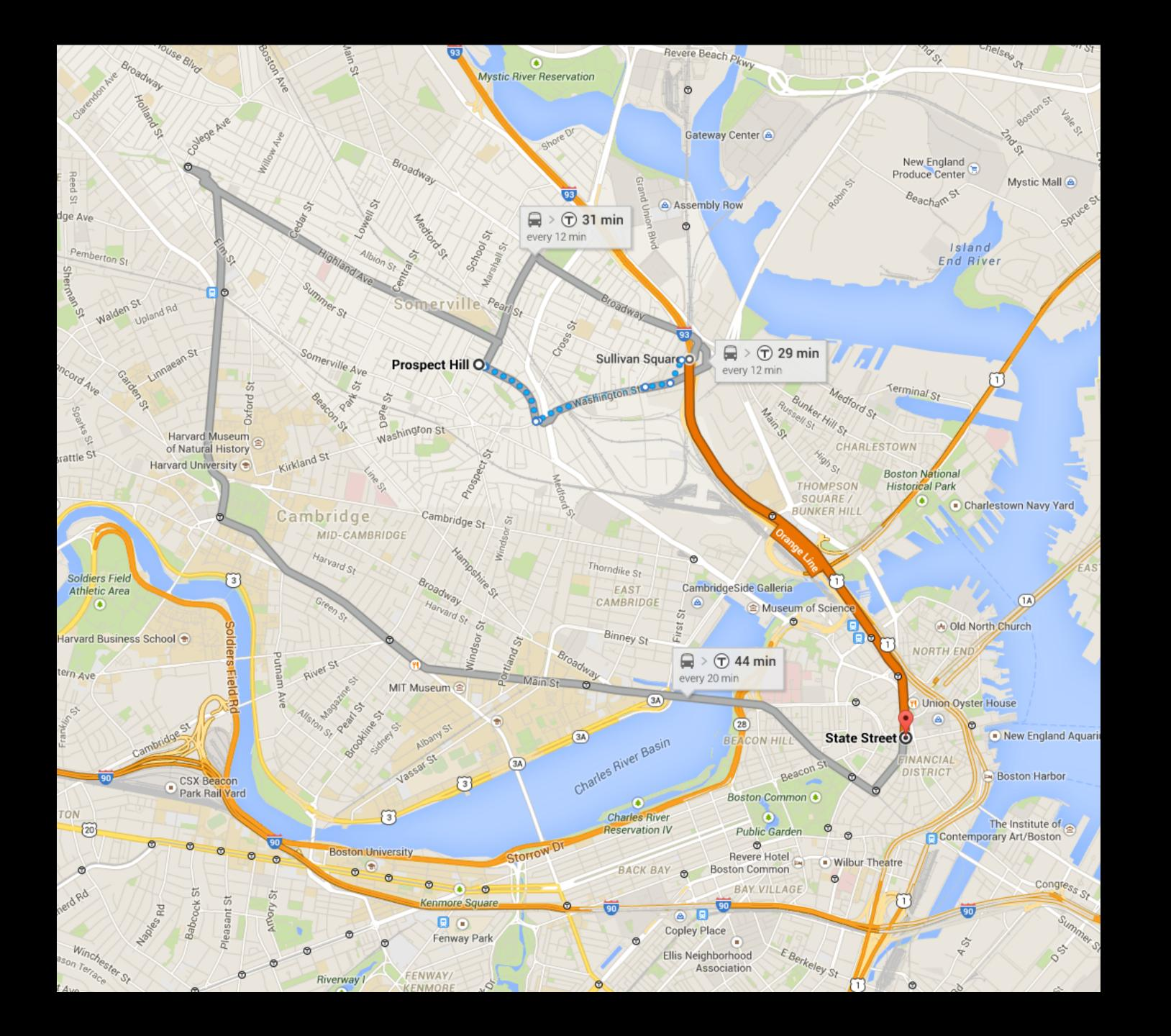
Locksmith -



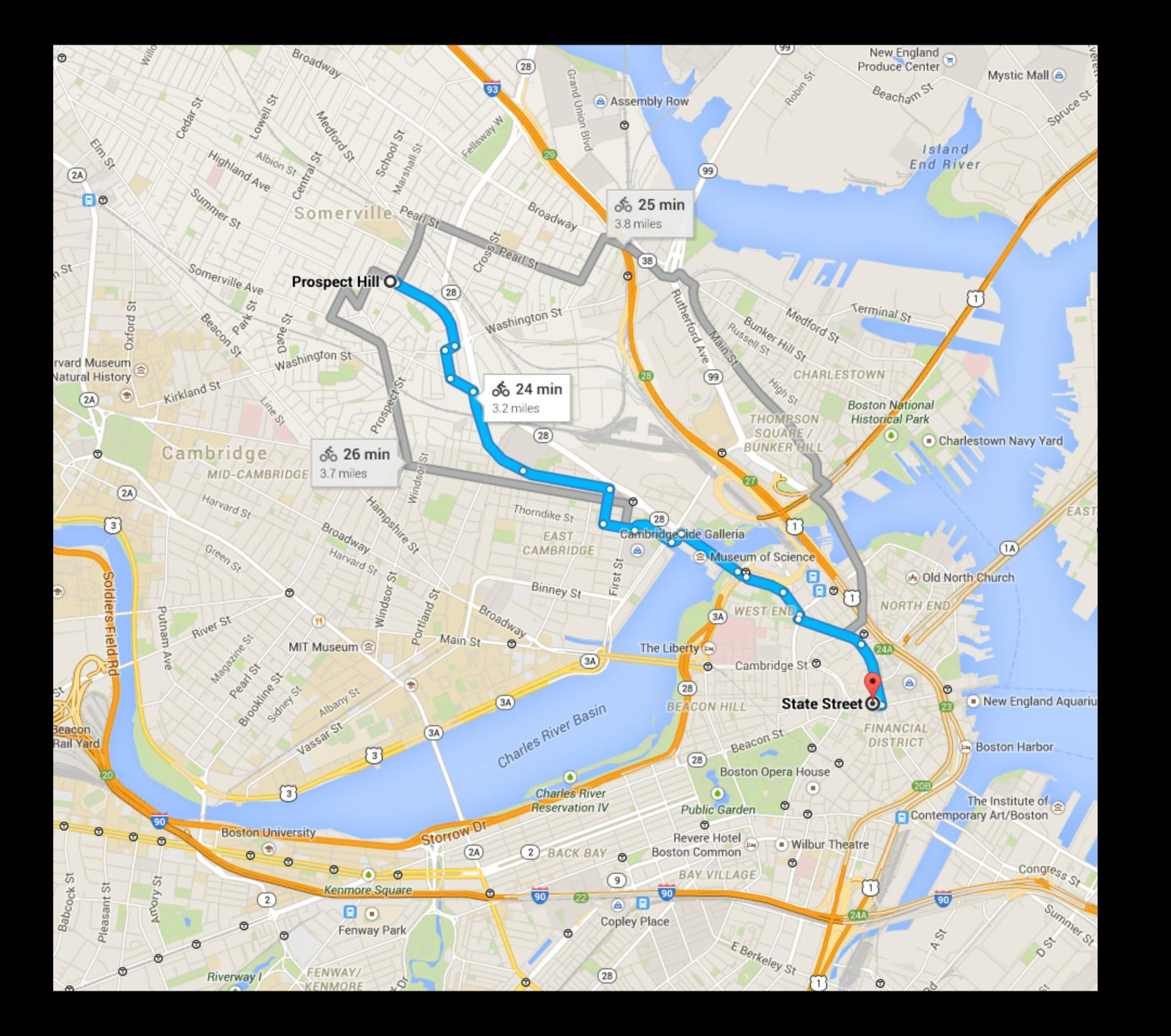


Managed Together





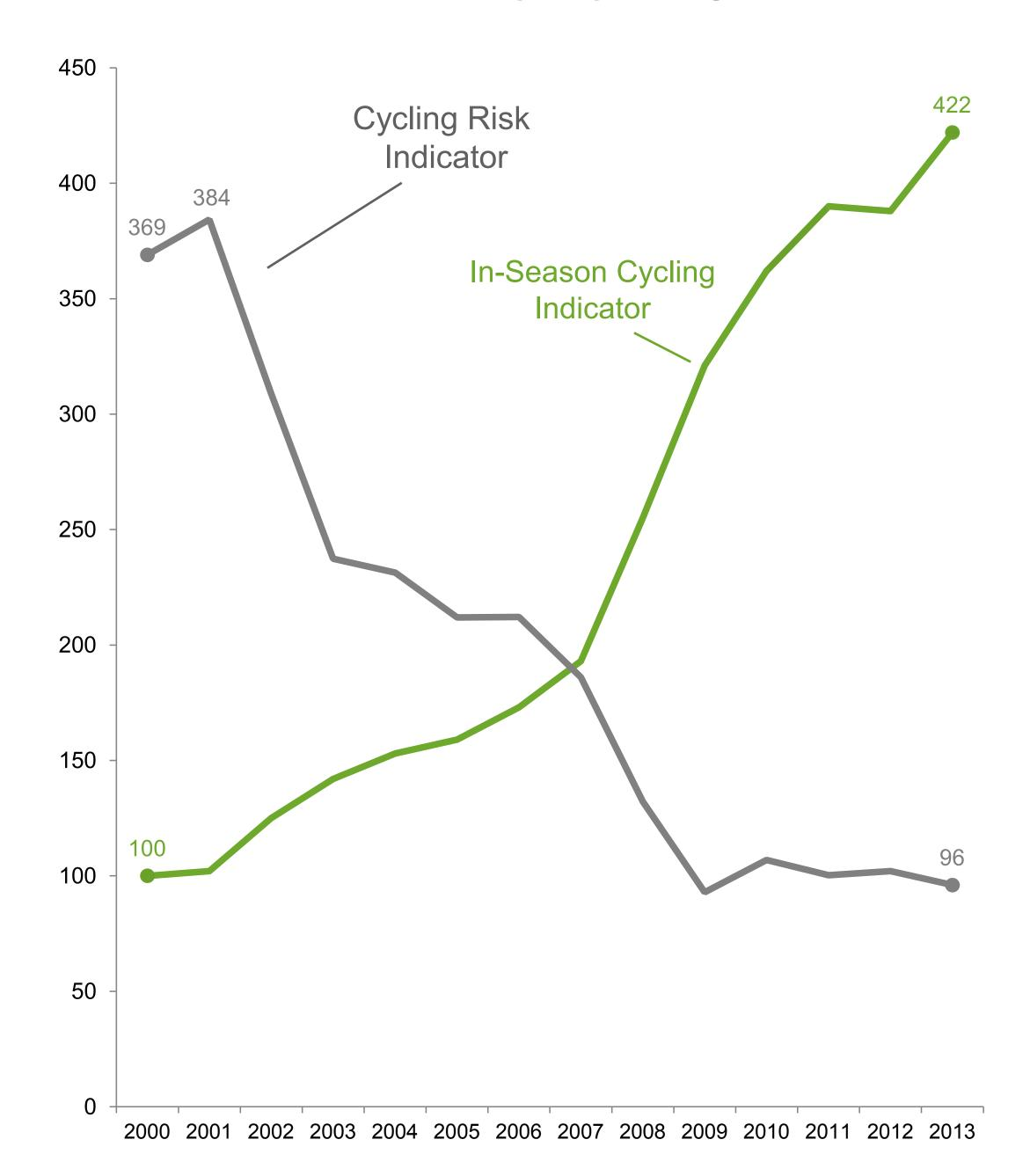
Transit Ride 29 to 44 Minutes




Bike Ride 24 to 26 Minutes



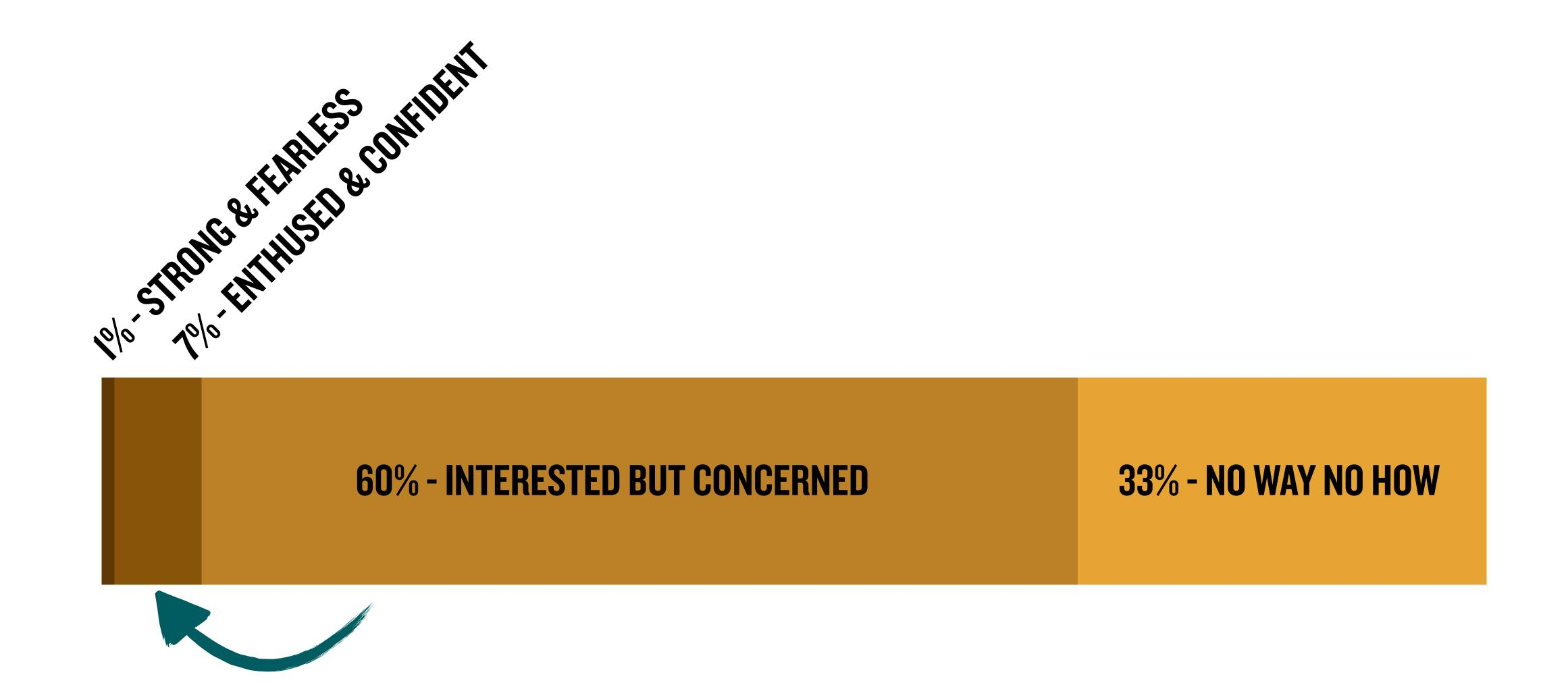
New York City Cycling Risk











Four Types of Transportation Cyclists in Portland

TOP 20 BIKE COMMUTE CITIES BY REGION

Which cities have the highest bike commuting modeshare by region? We've categorized cities into four regions: East, Midwest, South and West.



EAST

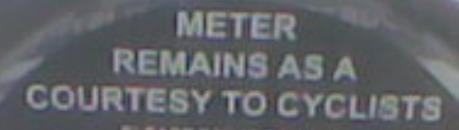
| CITY | % BIKE COMMUTERS | # BIKE COMMUTERS | POPULATION |
|-------------------|------------------|------------------|------------|
| SOMERVILLE, MA | 7.8% | 3,631 | 78,814 |
| CAMBRIDGE, MA | 6.5% | 3,836 | 107,276 |
| WASHINGTON, DC | 4.5% | 14,986 | 646,449 |
| NEW HAVEN, CT | 2.7% | 1,471 | 130,654 |
| PHILADELPHIA, PA | 2.3% | 14,177 | 1,553,165 |
| PITTSBURGH, PA | 2.3% | 3,349 | 305,838 |
| BOSTON, MA | 2% | 6,662 | 644,710 |
| PROVIDENCE, RI | 1.7% | 1,361 | 177,995 |
| UNION CITY, NJ | 1.6% | 524 | 68,248 |
| BUFFALO, NY | 1.6% | 1,661 | 258,945 |
| PORTLAND, ME | 1.6% | 537 | 66,316 |
| WILMINGTON, DE | 1.5% | 419 | 71,520 |
| NEWTON, MA | 1.4% | 592 | 87,977 |
| NEW YORK, NY | 1.2% | 46,065 | 8,405,837 |
| ELIZABETH, NJ | 1.2% | 643 | 127,552 |
| BETHESDA, MD | 0.97% | 325 | 66,364 |
| HARTFORD, CT | 0.94% | 420 | 125,035 |
| PASSAIC, NJ | 0.91% | 258 | 70,876 |
| SYRACUSE, NY | 0.9% | 527 | 144,675 |
| SILVER SPRING, MD | 0.8% | 346 | 76,563 |

PHOTO BY PAMELA PALMA

7.8% Bike Commuters

Source: League of American Bicyclists





PLEASE PAY AT PAY BOX



METER REMAINS AS A










Base, Middle, Top



Scale & Rhythm of the Facade





Proportion of Openings



Respect the Street Wall



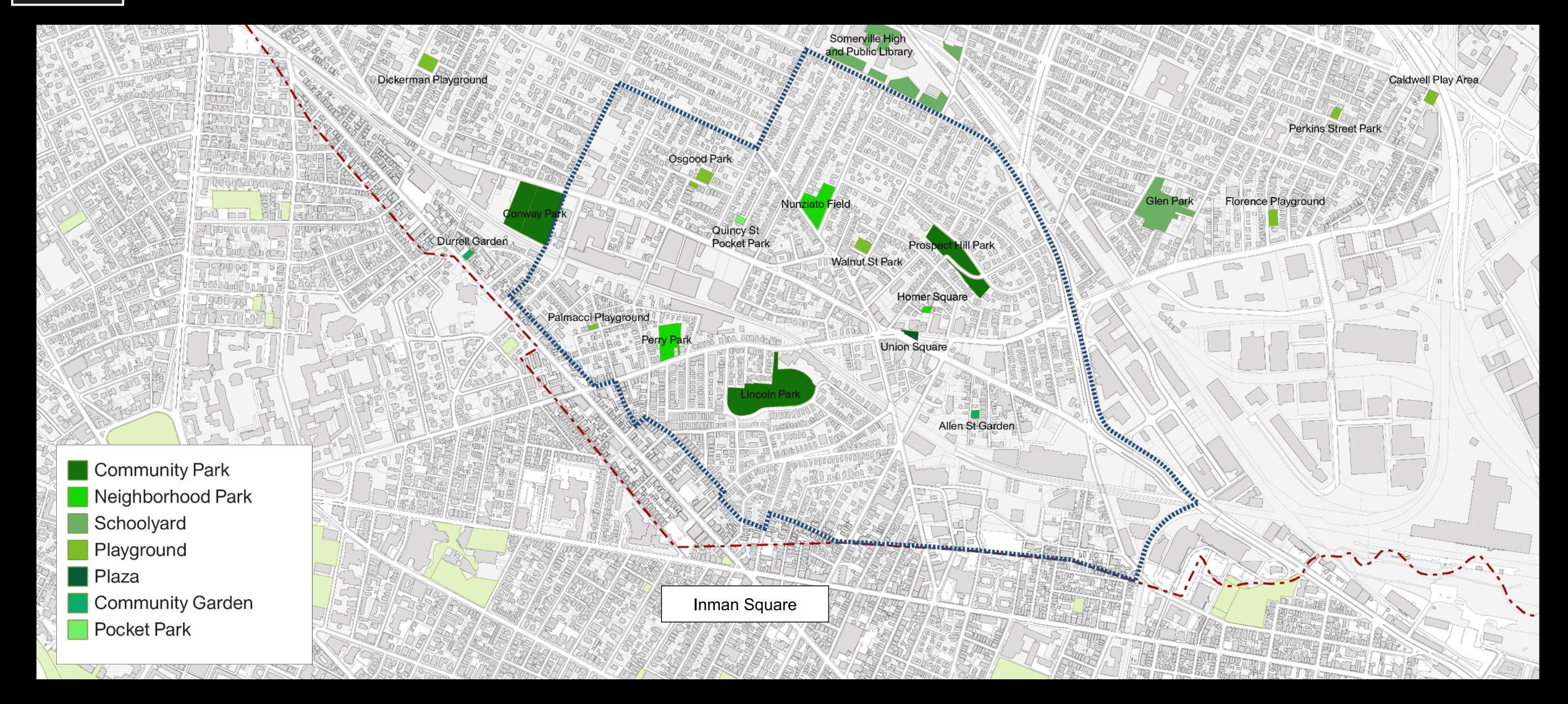




The National Recreation and Park Association recommends between 6.25 and 10.5 acres of park land, per 1,000 residents.

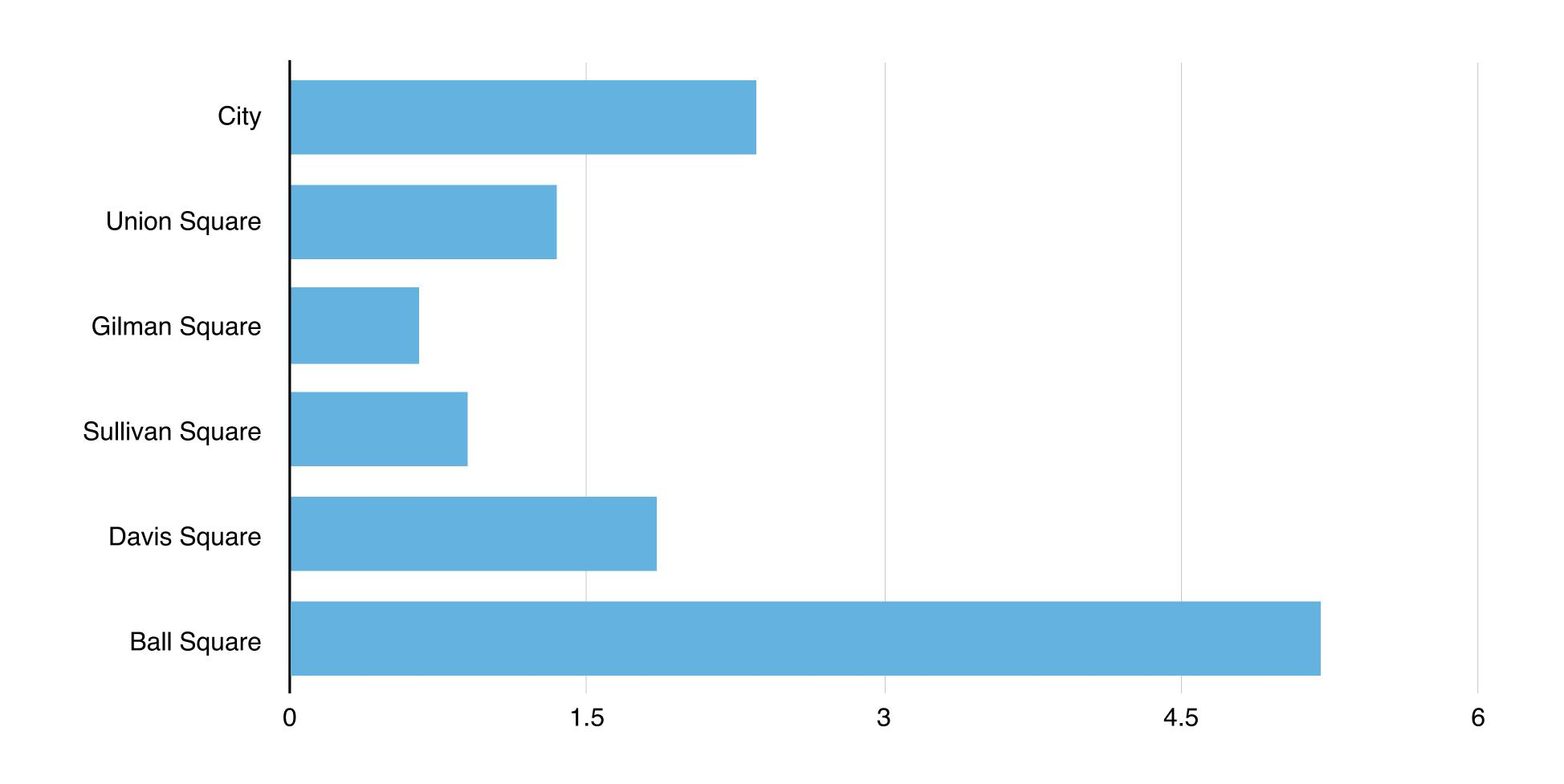


Open Space





Acres of Open Space per 1,000 Residents









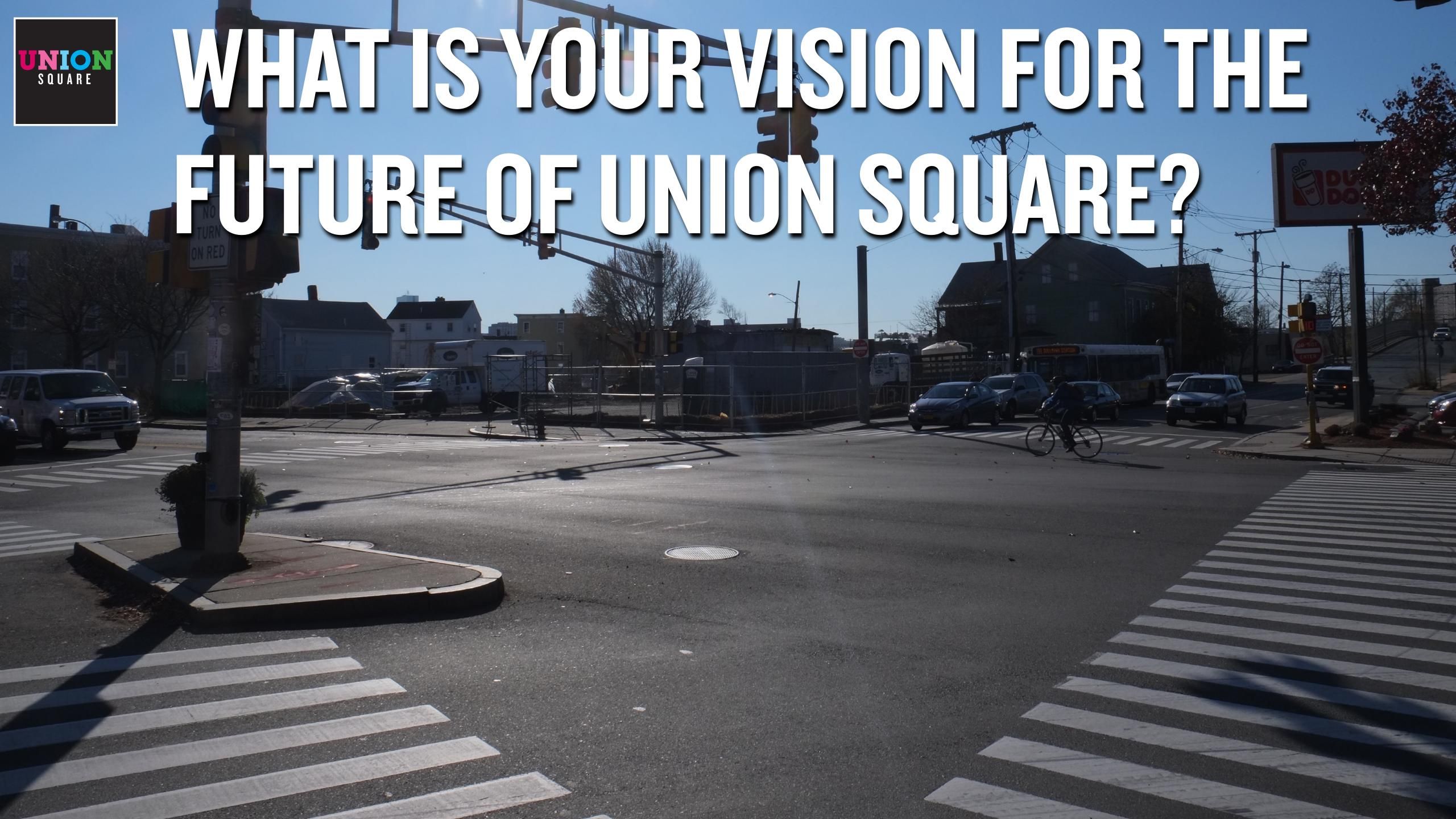














TONIGHT'S ACTIVITIES

1. Introduce Yourselves

2. Pick a Spokesperson

3. Write / Draw as much as possible.







Say hello... Take a moment to allow everyone at your table to introduce themselves, share their affiliation (city employee, resident, etc), and mark on the map where they live.

MAPPING ACTIVITY

PURPOSE: The mapping activity is an opportunity to gather information from the community. This information will help the Somerville by Design team begin the process of generating the neighborhood plan. The more information you can provide about the details of living, working, and enjoying your neighborhood, the better.

INSTRUCTIONS: TALK WITH YOUR MARKERS and draw ideas on the map. If ideas can't be drawn, make written notations in marker. Everyone should work together to keep the conversation moving forward, so we can capture as many ideas as possible.

Topics to discuss might include the following:

Development: Where are the best locations for new development? Where are there occupied sites that should have their buildings improved or rebuilt entirely. Are there buildings that should be protected from new development?

Community Character: Where are the places that you feel best define Union Square's unique character? Where are places that need improvement?

Building Height: Are there places that would be appropriate for greater building height?

Building Scale: Are there examples of new buildings that fit well into the scale of Union Square? Are there examples of buildings that appear to be too big in scale?

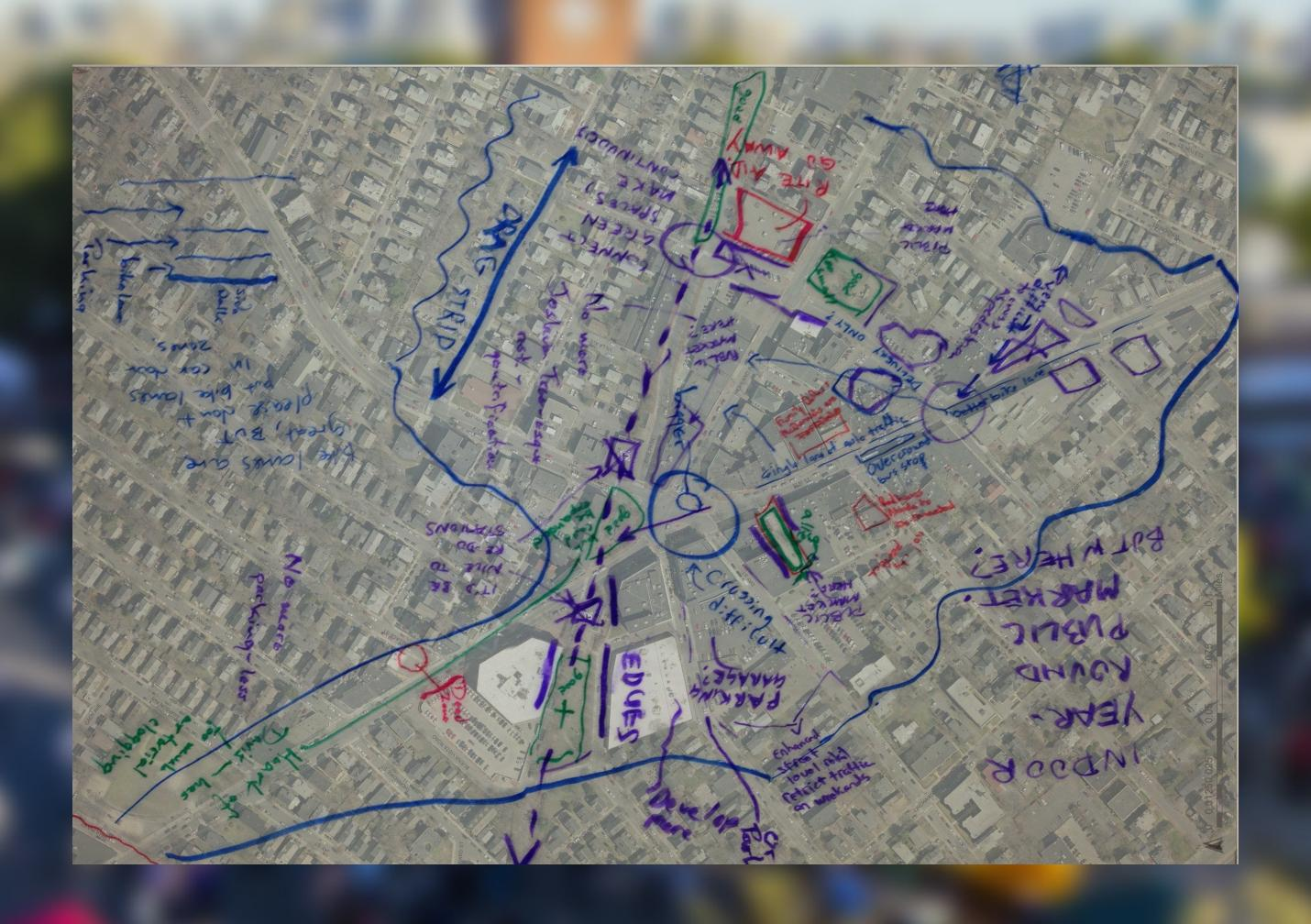
Civic Space: Where are your favorite gathering places? Where should additional parks, playgrounds, plazas or squares be located? Where is there open space that is underutilized?

Housing: Is there a need for additional housing? Where should it be located? Are there other types of housing not already found in Somerville that are appropriate?

Streets: Where are the best streets for walking and biking? What makes them feel right? Which streets feel uncomfortable and could use improvement?



ACTIVITY 1: Neighborhood Mapping 15 minutes













ACTIVITY 2: Visual Preference

Survey - 20 Minutes









REPORT OUT



somervillebydesign.com



CNU

CNU NEW ENGLAND



Welcome to MyUSQ!

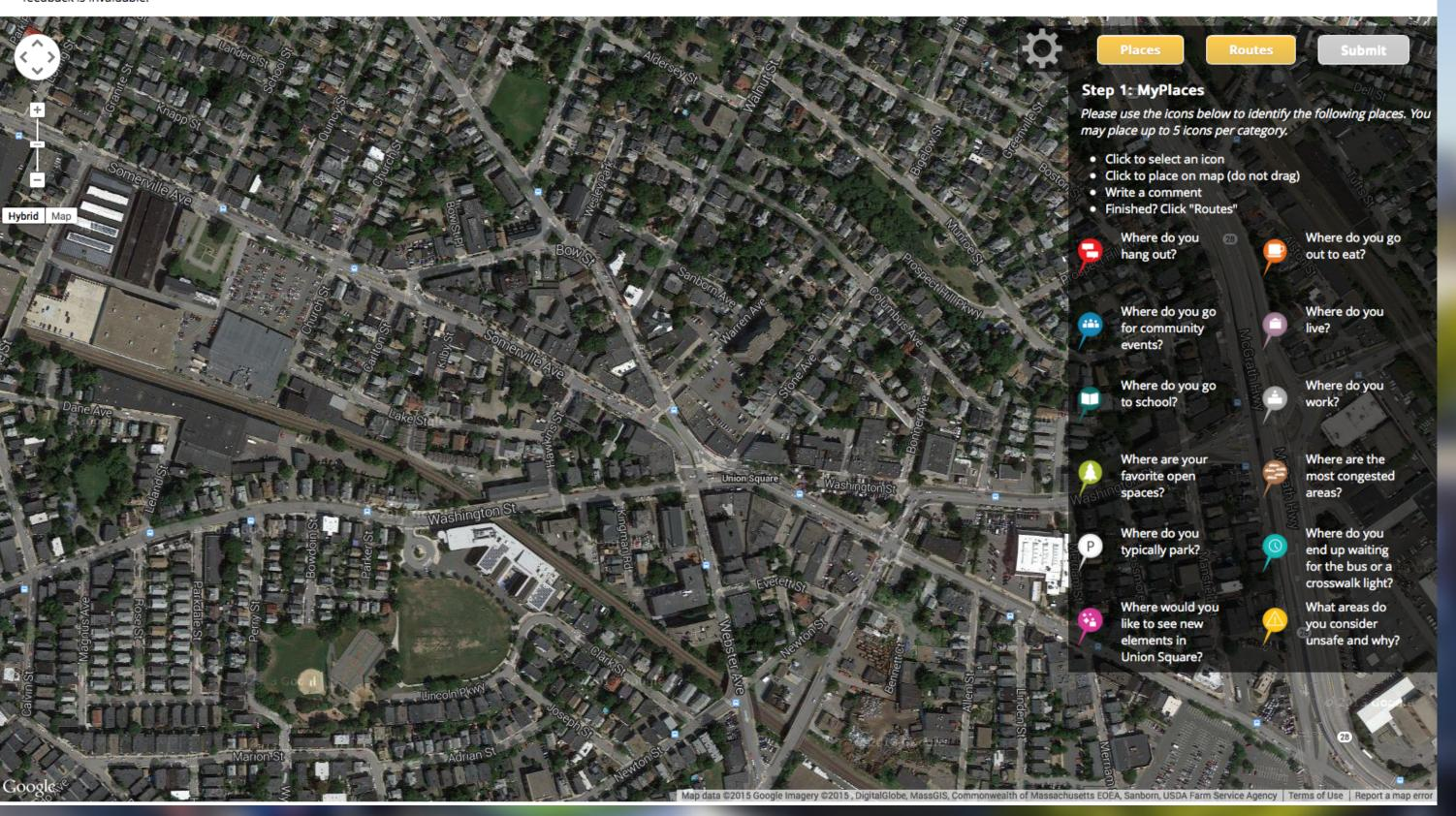
As part of the Mobility Revolution event hosted by CNU New England and sponsored by the Audi Urban Future Initiative, we've developed a graphic mapping survey to understand use and route patterns. Please tell us about how you use and experience Union Square and the broader Somerville area today — where you hang out, how you move throughout the area, and possibilities for Union Square. Findings from this survey will be presented at the September 13th event at The Armory. Thank you for participating. Your feedback is invaluable!

Ground rules:

- You can zoom in and zoom out using the + / signs, or by using the mouse scroll wheel.
- You can use the hand tool to move around the map.
- The extent of the map defines the boundary of the survey. Please place icons and routes on the map.
- You can write a comment after placing the icon.

Instructions:

- Step 1: MyPlaces asks you to place icons on the map related to specific categories.
- Step 2: MyRoutes asks you to draw your typical routes.
- Submit Page: We ask a few questions to get to know you.



www.myusq.net



#PlanUnionSquare



JANUARY 8

Utility and Streetscape Improvements

6:30 PM

at the Argenziano School

#PlanUnionSquare

www.somervillebydesign.com